

17th conference on "Harmonisation within Atmospheric Dispersion Modelling for Regulatory Purposes"

Budapest (Hungary)

9 May 2016

Joint Research Centre



UDINEE project: international platform to evaluate urban dispersion models' capabilities to simulate Radiological Dispersion Device

Miguel A. Hernández Ceballos¹, Stefano Galmarini¹, Steven Hanna², Thomas Mazzola³, Joseph Chang⁴, Roberto Bianconi⁵, Roberto Bellasio⁵ and UDINEE modelling community

¹European Commission, Joint Research Centre ²Hanna Consultants, Kennebunkport, ME USA ³Engility, Lorton, VA, USA

⁴Homeland Security Studies and Analysis Institute, Falls Church, VA
⁵Enviroware srl, Concorezzo, Italy





URBAN DISPERSION INTERNATIONAL EVALUATION EXERCISE (UDINEE)



Led by the **EC-Joint Research Centre (DG-JRC)** with the

support of the U.S. Defense Threat Reduction Agency (DTRA)



INDEX

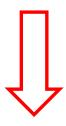


- 1) Background
- 2) UDINEE project: Overview
 - 2.1. Objectives and benefits
 - 2.2. Tools: JU2003 and ENSEMBLE
 - 2.3. Participants
 - 2.4. Methodology
- 3) UDINEE project: Preliminary results
 - 3.1. SF6 0.5 sec time series
 - 3.2. SF6 1 min grid
- 4) Conclusions

Background



• JRC project: "Assessment and validation of modelling tools and decision support systems addressing CBRN releases" (End date: 16 – 07 – 2014)




Internationally coordinated model evaluation activities for urban dispersion models





URBAN DISPERSION INTERNATIONAL EVALUATION EXERCISE (UDINEE)



Verify and evaluate the capacities of dispersion models to

simulate realistic Radiological Dispersion Device (RDD) in

urban environments

UDINEE: Benefits



- assess the <u>real capacity</u> of these systems <u>to respond to emergency</u> <u>situations</u>: timeliness of the prediction, accuracy of the prediction, limitations;
- support the use of local models for <u>decision making and policy</u>
 <u>development</u>;
- identify where should be envisage further research to complement missing aspects not yet covered by currently available modelling systems.

Joint Research Centre

UDINEE: Tools



UDINEE is based on:

Observational database

Joint Urban 2003 (JU2003) field experiment in Oklahoma City

Web-based platform

ENSEMBLE system

PARTICIPANTS

UDINEE:Participants



Model name	Institution (Country)			
Europe (8 models – 6 institutions)				
ESTE CBRN	Abmerit (Slovak)			
Parallel-Micro-SWIFT-SPRAY (PMSS)	CEA (France)			
microRMS / MSS	CNR-ISAC (Italy)			
NAME / NAME URBAN	Met Office (UK)			
EULAG	National Centre for Nuclear Research (Poland)			
ADREA-HF	National Centre for Scientific Research "Demokritos" (Greece)			
North American (2 models – 2 institutions)				
Canadian Urban Dispersion Modelling System (CUDM)	Meteorological Service of Canada (Canada)			
MM5-SCIPUFF/UDM	DTRA (EE UU)			

Centre

UDINEE: Tools



UDINEE is based on:

Observational database

Joint Urban 2003 (JU2003) field experiment in Oklahoma City

- One of the most comprehensive field campaigns in an urban environment
- Urban field experiment with instantaneous non-buoyant releases (by popping a balloon of SF6) at ground levels (1.5 m) with gas/aerosol mixture similar to RDD
- Intensive Operational Periods (IOPs) (Day (5) and night (4)) with large set of monitoring observations



UDINEE is based on:

Web-based platform

ENSEMBLE system

http://ensemble2.jrc.ec.europa.eu/public/

What is?

Platform where several simulations from many models are uploaded together with observations, and a tool for the simultaneous analysis of the results of several models and for the ensemble analysis.

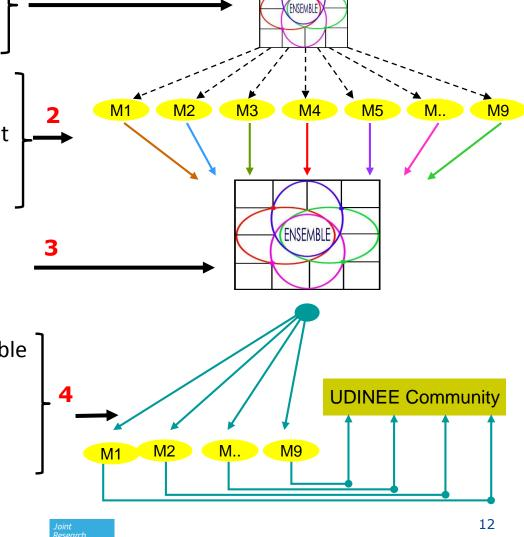






UDINEE:Methodology

- Definition of the case study (IOPS)
- JU2003 data were uploaded
- Modellers produce model results
- Transform them in ENSEMBLE format
- Upload them on the system
- Results are ready for consultation
- Suites of statistical routines available for quantitative evaluation
- Ensemble treatments



Commission

UDINEE: Deliverables



a) Time series

a.1) SF6

Sampling sites: 9 (Different locations in each IOP)

Reference height: 2 m

Time resolutions: 0.5 sec

a.2) Meterological parameters

Sampling sites: 20 (Same location)

Reference height: 2 m

Time resolutions: 10 min

UDINEE: Deliverables



b) Grid

Grid: horizontal resolution of 5 m (1.4 *1.6 km) and with 57 vertical levels (from 0 to 402 m)

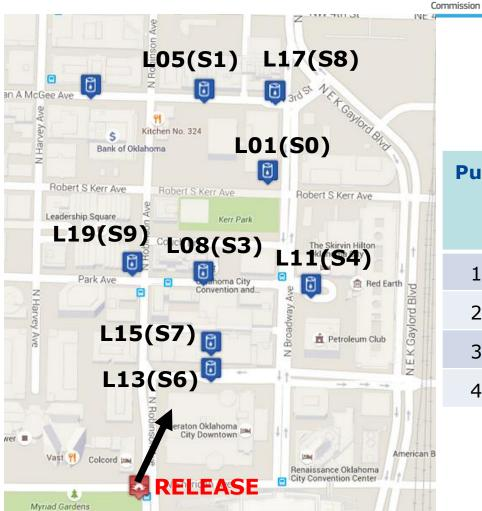
Time resolution: 1 min

Variables:

- Variable 1 SF6 concentration (pptv)
- Variable 2 Average horizontal wind (m / s)
- Variable 3 Average vertical wind (m /s)
- Variable 4 Average horizontal wind direction (deg)
- Variable 5 Turbulent kinetic energy (m2 / s2)

UDINEE: Preliminary results





IOP3

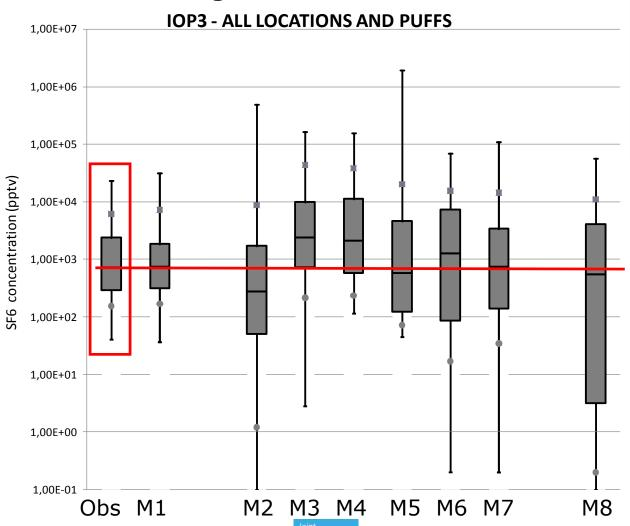
9th July 2003

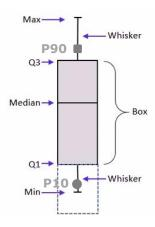
Puff	Release time (CST)	Mass (g)	Wind speed	Wind direction
1	0800	1001	3.7	196
2	0820	1005	3.7	196
3	0840	1000	3.7	196
4	0900	1004	3.7	196

UDINEE: Preliminary results

**** European Commission

Comparison for all values registered in IOP3



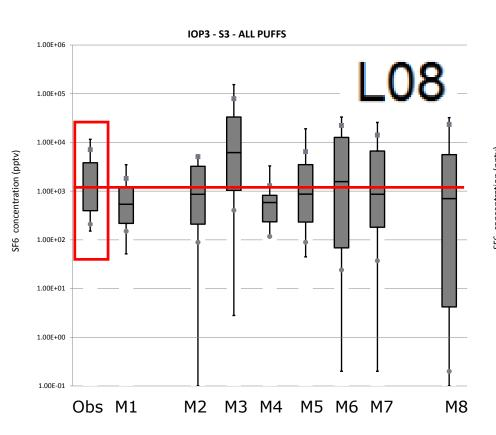


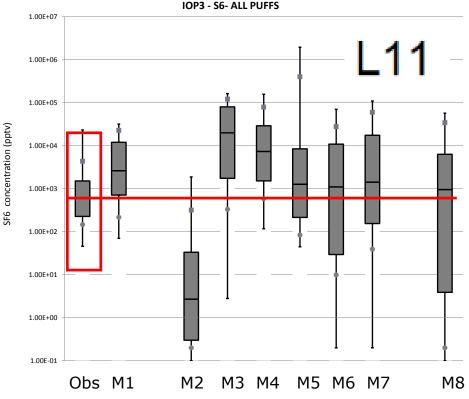
31 May 2016

16

UDINEE: Preliminary results European Commission

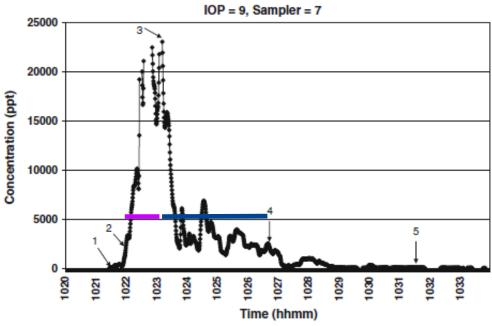
Comparison for all values registered in the same sampling site during IOP3







Comparison of parameters characterizing the time series

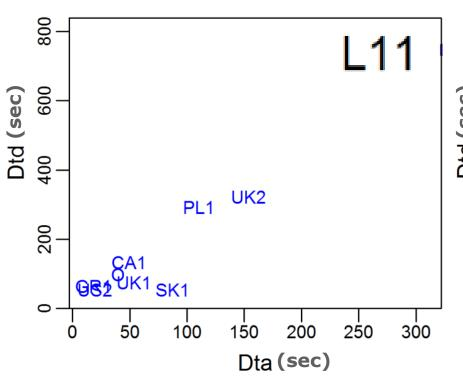


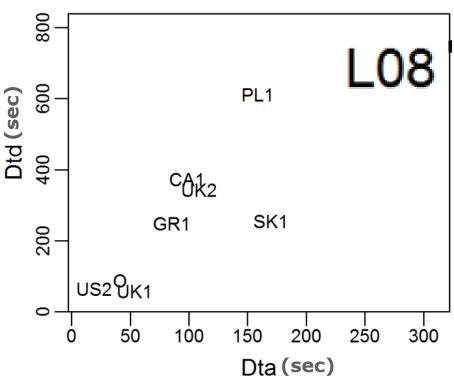
- Dta= Time difference between Cmax and time when the concentration is greater than or equal to 0.1*Cmax for the first time
- **Dtd** = Time difference between Cmax and time when the concentration is greater than or equal to 0.1*Cmax for the last time

UDINEE: Preliminary results



Comparison of parameters characterizing the time series in different sampling sites



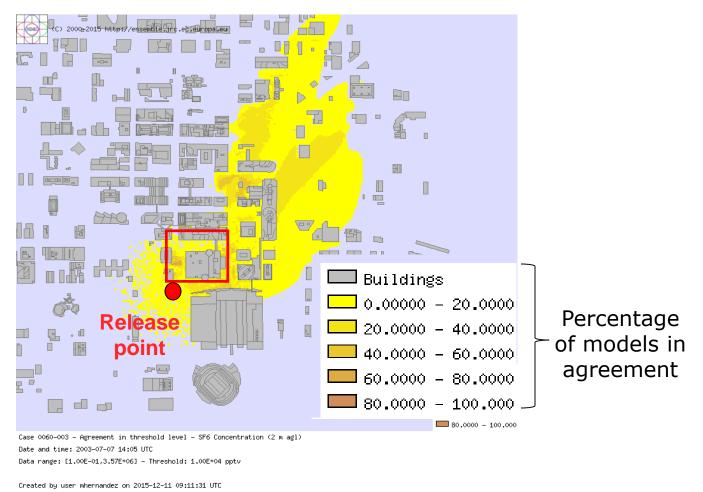


19

UDINEE: Preliminary results European Commission

b) Grid (SF6 concentration)

Horizontal dispersion – Horizontal agreement between models; five minutes after the first release – 2m

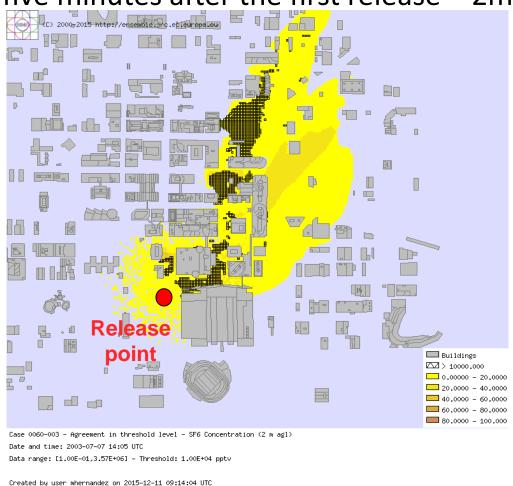


UDINEE: Preliminary results European Commission

b) Grid (SF6 concentration)

Horizontal dispersion – Contribution of each model

five minutes after the first release - 2m



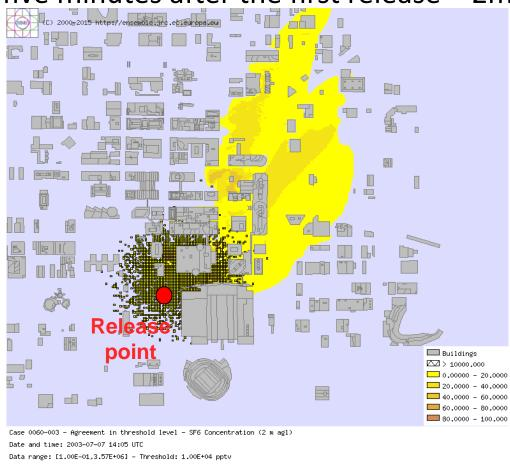
UDINEE: Preliminary results

b) Grid (SF6 concentration)

Horizontal dispersion - Contribution of each model

five minutes after the first release - 2m

Commission



Created by user mhernandez on 2015-12-11 09:19:59 UTC

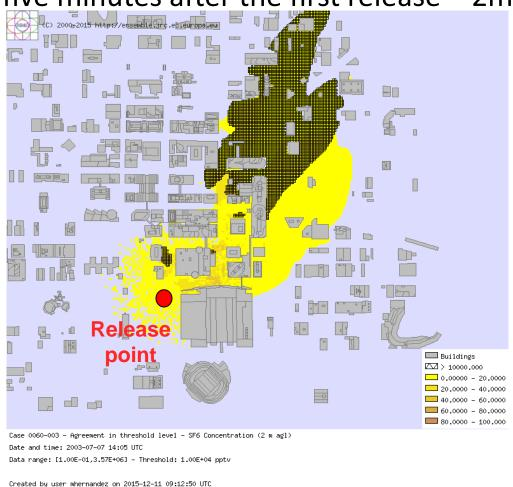
UDINEE: Preliminary results European

b) Grid (SF6 concentration)

Horizontal dispersion - Contribution of each model

five minutes after the first release - 2m

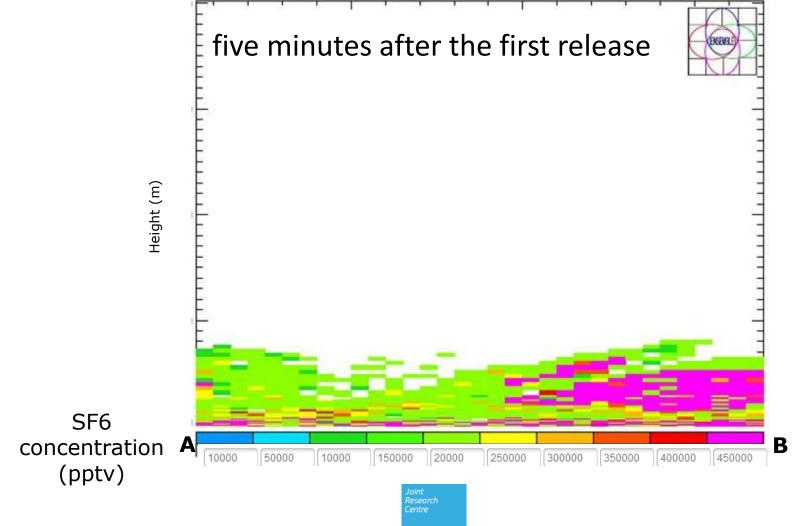
Commission



UDINEE: Preliminary results European Commission

b) Grid (SF6 concentration)

Vertical dispersion – average of models



UDINEE: Conclusions



- UDINEE is the first multi-model urban dispersion model comparison for RDD releases;
- Temporal and spatial (horizontal and vertical) evaluation of models is performed;
- The first preliminary results show differences with observations and between model results according to the sampling locations.



UDINEE project: international platform to evaluate urban dispersion models' capabilities to simulate Radiological Dispersion Device

Miguel A. Hernández Ceballos, Stefano Galmarini, Steven Hanna, Thomas Mazzola, Joseph Chang, Roberto Bianconi, Roberto Bellasio and UDINEE modelling community

> <u>miguel.hernandez@jrc.ec.europa.eu</u> <u>stefano.galmarini@jrc.ec.europa.eu</u>