

Budapest, Hungary, 9-12 May 2016

# WRF-CAMX APPLICATION TO THE PEARL RIVER DELTA REGION



Diogo Lopes<sup>1</sup>, Joana Ferreira<sup>2</sup>, Ka In Hoi<sup>1</sup>, Kai Meng Mok<sup>1</sup>, Ana I. Miranda<sup>2</sup>, Ka Veng Yuen<sup>1</sup>

 <sup>1</sup> Department of Civil & Environmental Engineering, Faculty of Science and Technology University of Macau, Macau SAR, China
<sup>2</sup> CESAM & Department of Environmental and Planning University of Aveiro, Aveiro, Portugal

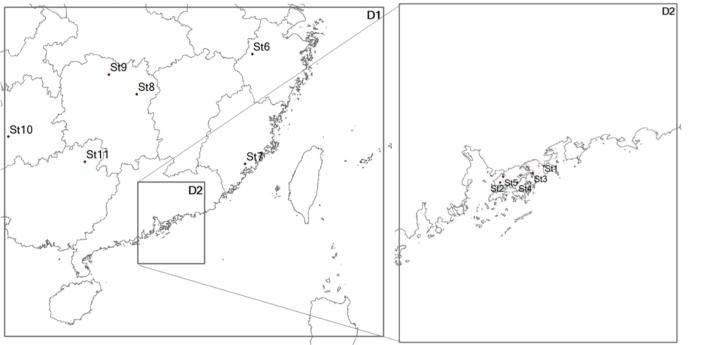
## Introduction

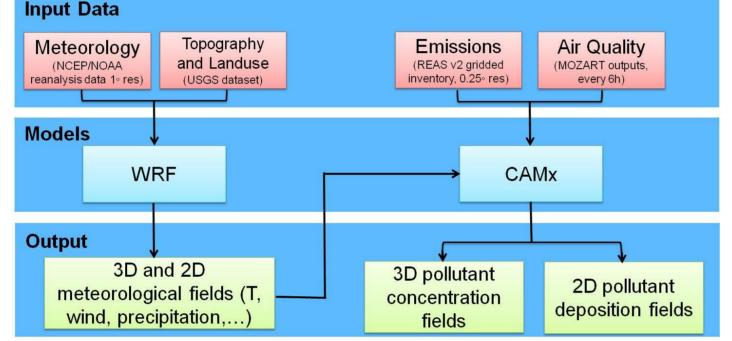
The Pearl River Delta (PRD) is one of the largest industrialized regions in China. It is located in the southern coast and it comprises nine municipalities (Guangdong province) and two special administrative regions (Macao and Hong Kong). In the last decades, the region recorded a rapid development, resulting in the increase of the energy consumption, atmospheric emissions and degradation of the air quality. Chemical transport modelling could be an useful tool to provide scientific advice on emission reduction strategies and air quality management. In this work, the WRF-CAMx system was applied to the PRD region. Its performance was evaluated to one winter (20<sup>th</sup>-30<sup>th</sup> Jan 2014) and one summer (10<sup>th</sup>-20<sup>th</sup> July 2014) 11-day periods. The system capability to simulate the most concerned pollutants (NO<sub>2</sub> and O<sub>3</sub>) in terms of air quality in the region was based on data from 11 air quality monitoring stations (St1 to St11).

# Modelling Setup

## Results

#### Simulation domains and WRF-CAMx system





The WRF-CAMx system was built over a coarse domain covering southeast coast of China (9 km<sup>2</sup> horizontal resolution) and a nested domain with 3 × 3 km<sup>2</sup> resolution (over the PRD region).

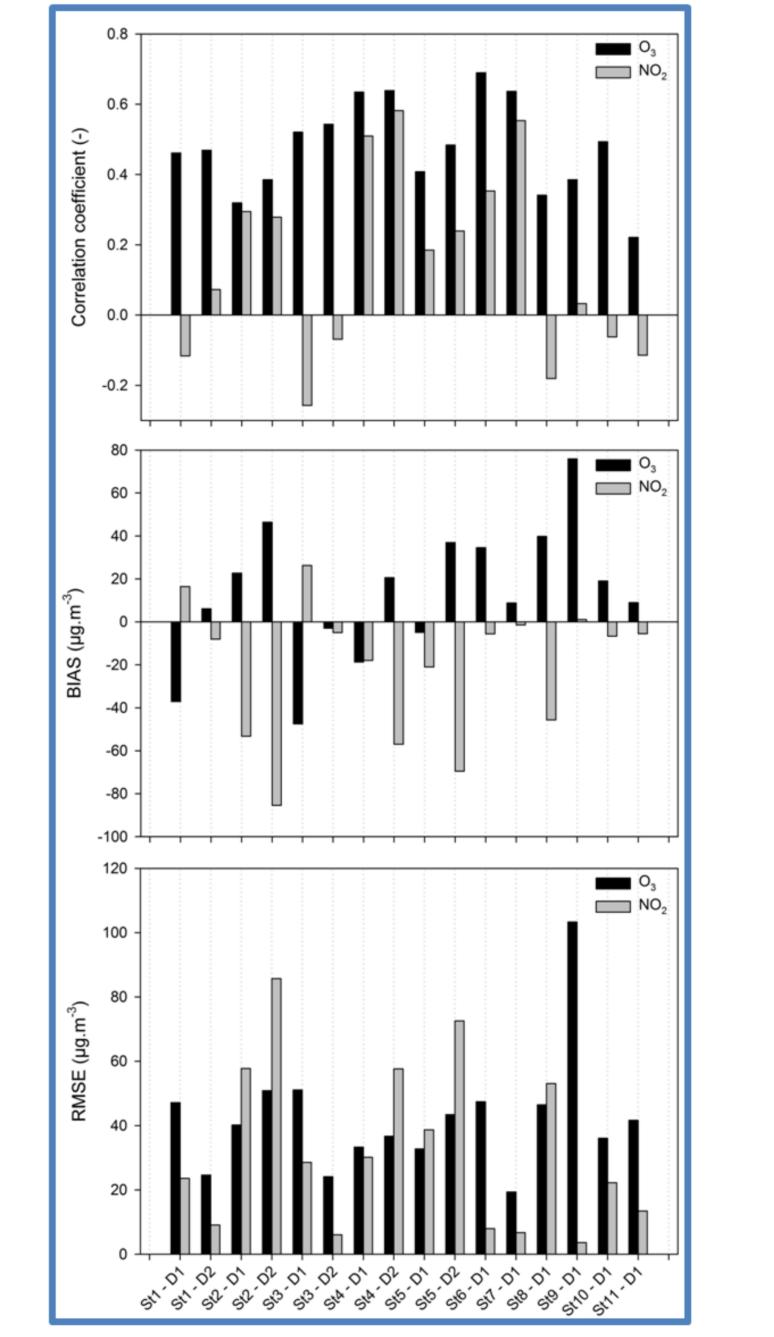


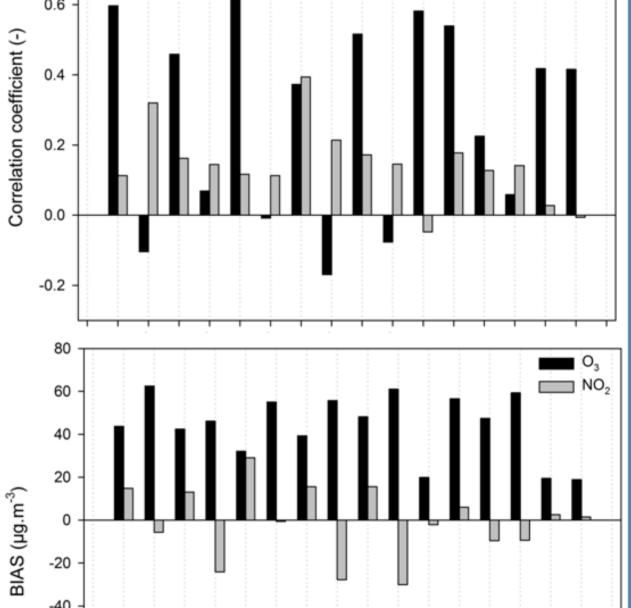


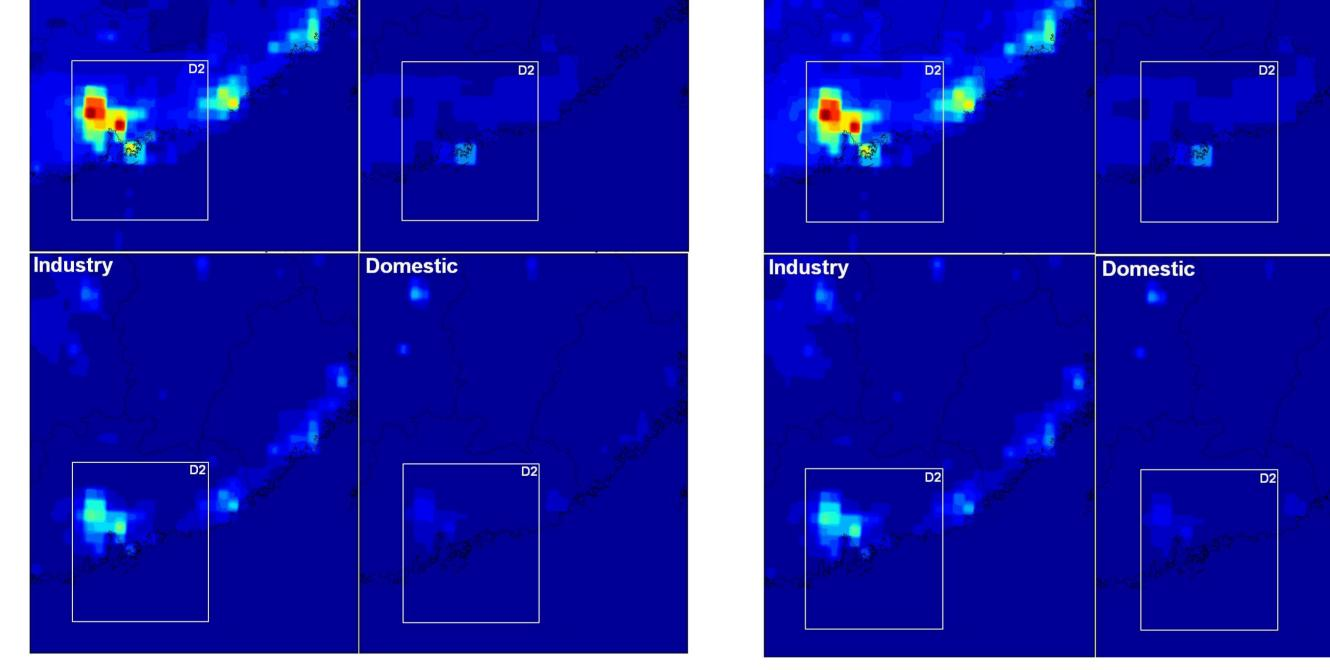
#### **Statistical parameters obtained for O<sub>3</sub> and NO<sub>2</sub>**

#### Winter episode

#### Summer episode







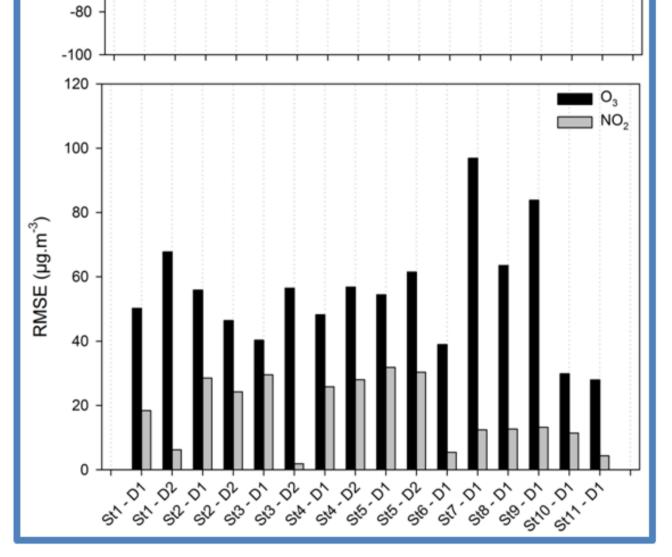
The industry is the main contributor to the total emissions in the innermost domain.

## Conclusions



• The  $O_3$  simulated values are better for the winter episode and the system tends to overestimate the  $O_3$  concentrations.

• For the NO<sub>2</sub>, the WRF-CAMx results revealed an overall better performance for summer (lower biases and error) and the system tends to underestimate the NO<sub>2</sub>



The evaluation of the WRF-CAMx performance for NO<sub>2</sub> and O<sub>3</sub> was done by computing the following statistical parameters: correlation coefficient (r), BIAS and root mean squared error (RMSE) (Borrego *et al.*, 2008). Simulated concentrations for CAMx D1 (9 km resolution) and D2 (3 km resolution) were compared with observations from 11 monitoring stations.

concentrations.

•The results pointed to the need to improve the NO<sub>2</sub> emission inventory, focusing on the temporal and spatial distribution of local sources.

### Reference

Borrego, C., Monteiro, A., Ferreira, J., Miranda, A.I., Costa, A.M., Carvalho, A.C., Lopes, M., 2008: Procedures for estimation of modelling uncertainty in air quality assessment 34, 613–620. doi:10.1016/j.envint.2007.12.005

### Acknowledgements

This study is supported by the Science and Technology Development Fund of the Macau SAR government under grant no. 079/2013/A3, the university multi-year research grant MYRG2014-00038-FST of the research committee of University of Macau and the university postgraduate studentship. The authors wish to thank the National Center for Atmospheric Research and ENVIRON Corp for their free open-source WRF and CAMx modelling system, respectively. This work was performed in part at the High Performance Computing Cluster which is supported by Information and Communication Technology Office at University of Macau.