

HARMO 15 Conference Madrid (Spain), 6-9 May 2013

15th International Conference on Harmonisation within **Atmospheric Dispersion Modelling for Regulatory Purposes**

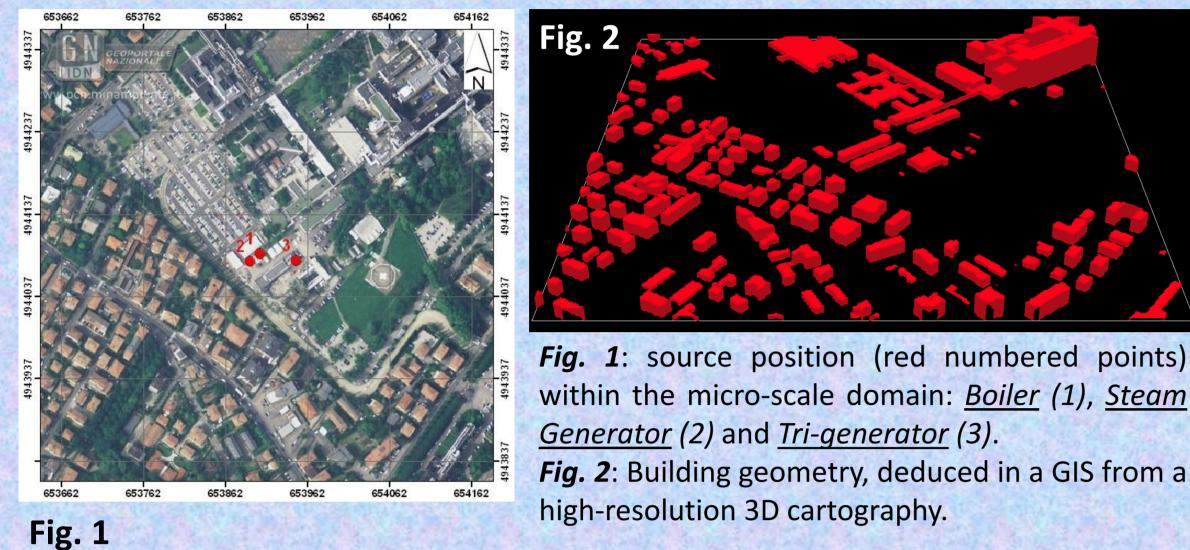


FROM LOCAL - SCALE TO MICRO - SCALE ASSESSMENT OF THE ATMOSPHERIC IMPACT OF THE POLLUTANT PLUME EMITTED FROM A POWER-PLANT STACK

Grazia Ghermandi, Sergio Teggi, Sara Fabbi, Alessandro Bigi and Marco Michele Zaccanti

Department of Engineering "Enzo Ferrari", via Vignolese 905, University of Modena and Reggio Emilia, Modena, 41125, Italy, Email: grazia.ghermandi@unimore.it

Abstract: A tri-generation power-plant has been designed in order to supply the energy demand for the city hospital of Modena (Northern Italy). A previous local-scale simulation of NO_x dispersion from the same plant (Ghermandi et al., 2012) showed that maximum average concentration values fall a few hundred meters nearby the plant stacks, in a densely populated urban area. The present study investigates NO_x dispersion pattern close to the plant by means of a micro-scale high-resolution domain, by taking into account turbulence effects due to the urban canopy.



Emission sources: The plant was sized according to safety criteria and the tri-generation unit is supported by two auxiliary devices: one conventional boiler and one steam generator, which emission patterns vary according to the hourly average fuel consumption in the monthly mean day. Stack heights are all equal to 10 m, except for the tri-generation unit (15 m).

within the micro-scale domain: Boiler (1), Steam

Micro - SWIFT - SPRAY

Software package for micro-scale simulations by Arianet s.r.l.:

Micro-SWIFT: Mass-consistent wind-field interpolator from on-site observations within building texture (Aria Tech., 2010).

Micro-SPRAY: 3D Lagrangian Particle Dispersion Model for airborne pollutant dispersion in urban environment (Arianet, 2010).

Domain & data set

Horizontal dimensions: 500 x 500 m².

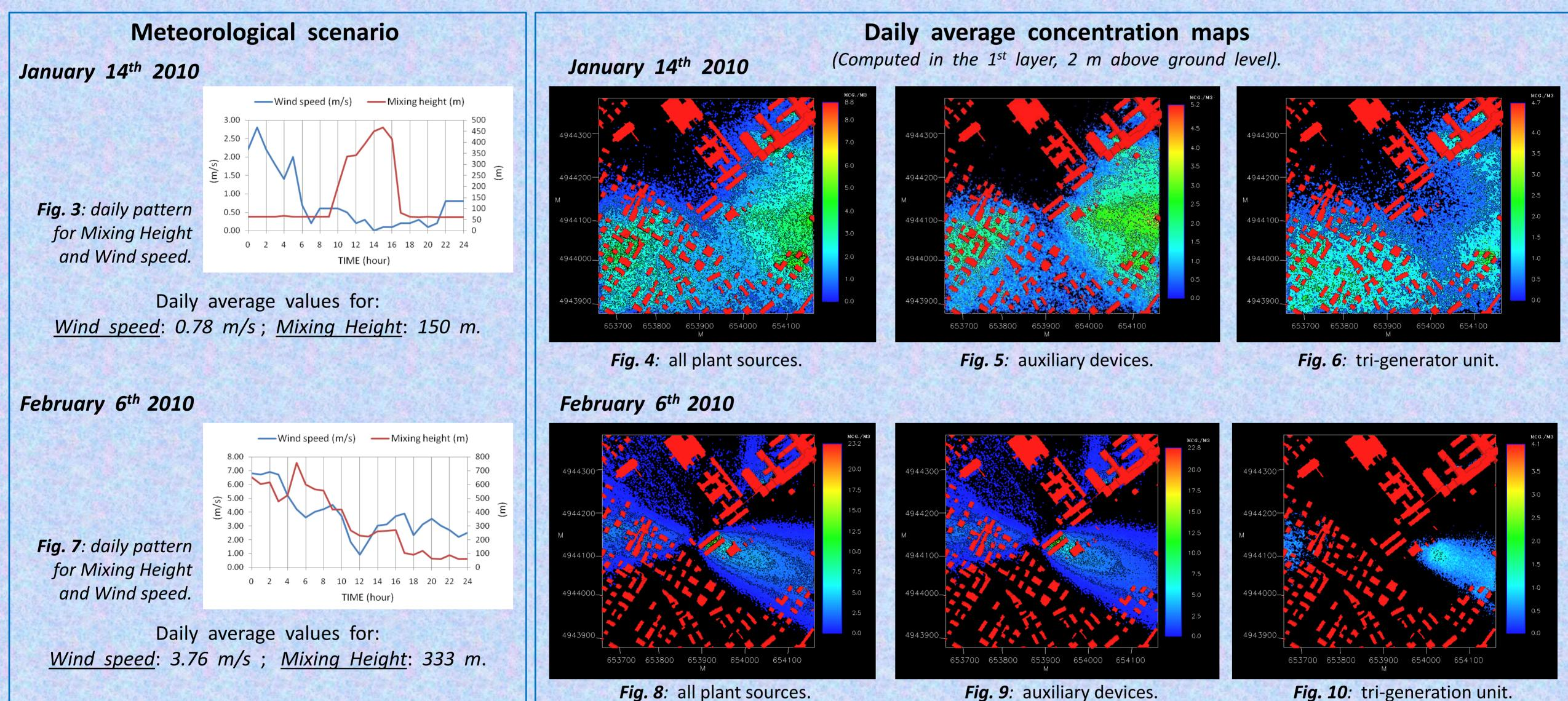
Domain top: 200 m above ground level.

Horizontal grid step: 2 m square cells.

Concentration computing: n. 20 vertical layers; 1st layer is placed 2 m above ground level.

Meteorological data: ARPA (Regional Environmental Agency), CALMET model and Osservatorio Geofisico of Modena & Reggio Emilia University.

Simulation period: two days (24 hours), January 14th and February 6th, according to different meteorological conditions in 2010 winter season.



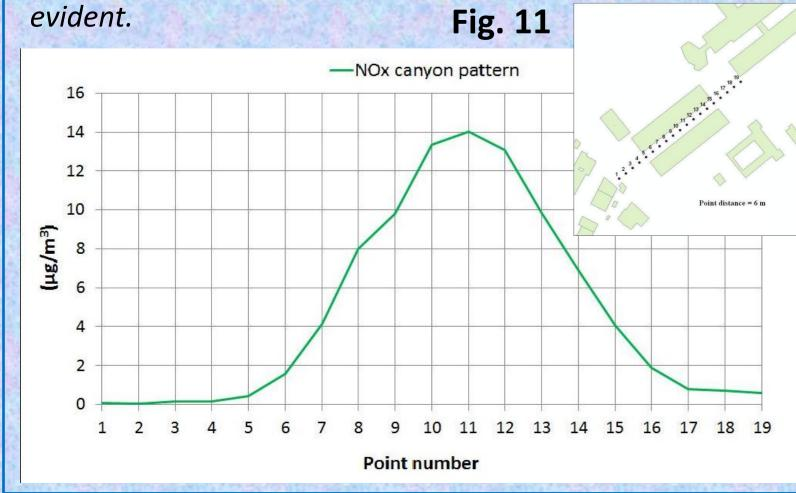
- January 14th, low wind conditions: pollutant plumes tend to stagnate in the surroundings of the sources, and there is no preferential direction • for plume dispersion. Mixing is confined nearby the sources and ground level impacts of the auxiliary devices and tri-generator are similar.
- February 6th, moderate wind conditions: wind force stretches plumes at ground level so that the combined effect of different stack eights and buildings becomes more relevant. Maximum daily average concentration values are one order of magnitude higher than in January 14th.

Canyon effect

Fig. 11: daily average NO_x concentration trend in the cavity between two buildings, where concentration maximum falls. Concentration values were interpolated from simulation results (February 6th). The concentration gradient between the cavity and the open field is quite

Conclusions

As shown in a previous local-scale simulation, performed over the whole 2010 winter season (Ghermandi et al., 2012), the atmospheric impact of auxiliary devices is the most relevant at ground level. This is mainly due to the combined effect of the emitted gas exit speed and the stack height, which are higher for the tri-generator unit than for the auxiliary devices. Nevertheless, at urban micro-scale, the combined effect of urban obstacles with bottom stacks may cause pollutant stagnation in urban canyons even in windy conditions when, on the contrary, more favourable conditions for pollutant dispersion should be expected.



References: Arianet, 2010: SPRAY5-General Description and User's Guide, ARIANET R2010.08. Aria Tech., 2010: SWIFT Wind Field Model, General Design Manual. ARPA E. R., 2008: Le analisi meteorologiche di ARPA - SIM: costruzione del dataset Calmet-SIM, vers. 1.0. Ghermandi G., Teggi S., Fabbi S., Bigi A., Zaccanti M. M., 2012: Tri-generation power plant and conventional boilers: pollutant flow rate and atmospheric impact of stack emissions. Atti del convegno SIDISA 2012, Milano, 26-29 Giugno 2012. Oke T. R., 1987: Boundary Layer Climates, Routledge, Cambrigde, 435 pp.