



Analyses and source identification of PM10 concentrations during episodes of air pollution in Eastern European areas

Amela Jeričević, Vedrana Džaja, Maja Telišman Prtenjak and Henk Bloemen





National Institute for Public Health and the Environment Ministry of Health, Welfare and Sport

OUTLINE

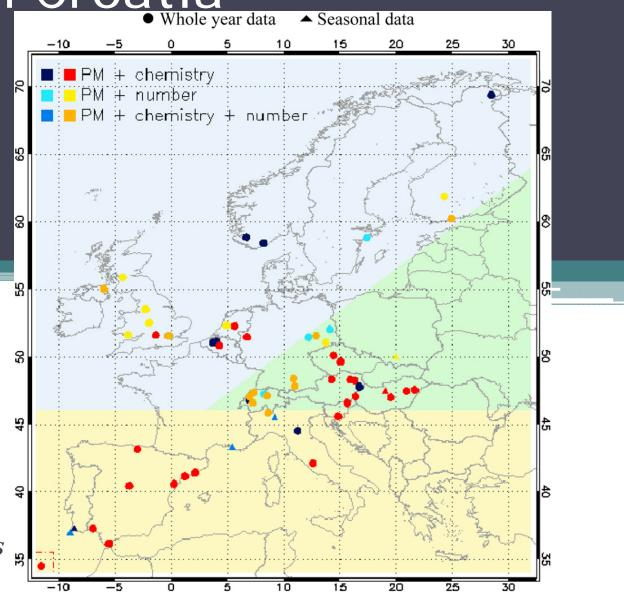
- Background
- PM analyses Croatia
 - Gap in knowledge
 - Trends and status of complience
 - Baseline urban/rural PM10, PM2.5 measurements
- Source identification during episodes
 - Hungary, Croatia, Serbia
 - Trajectory, WRF, satelite data
- Conclusions

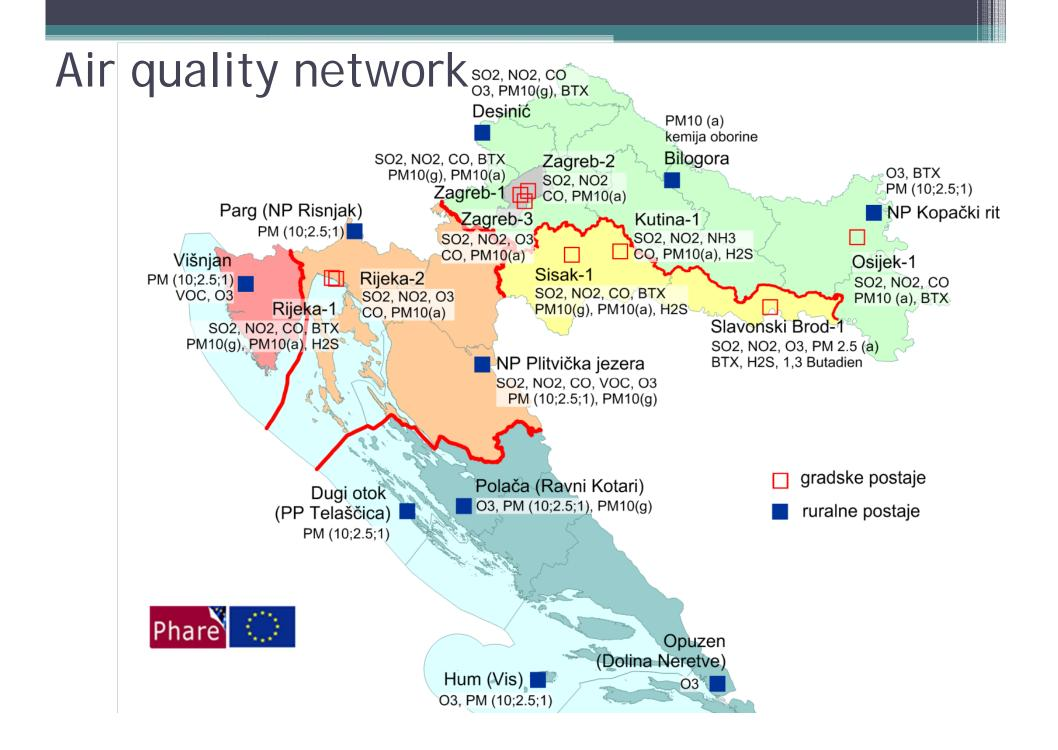
Background

- PM one of major AQ concernes-adverse health effects
- Complex mixture: solid and liquid part., OM, CE, SIA, TM
- Sources: direct-antropogenic, natural & SOA
- Many EU countries report exceedances of allowed 35 of daily PM limit value 50 $\mu g/m3$ or even yearly average 40 $\mu g/m3$
- Harmonized application off source determination/apportionment techniques is essential for efficient mannagement and planning

PM levels in Croatia • Whole year data

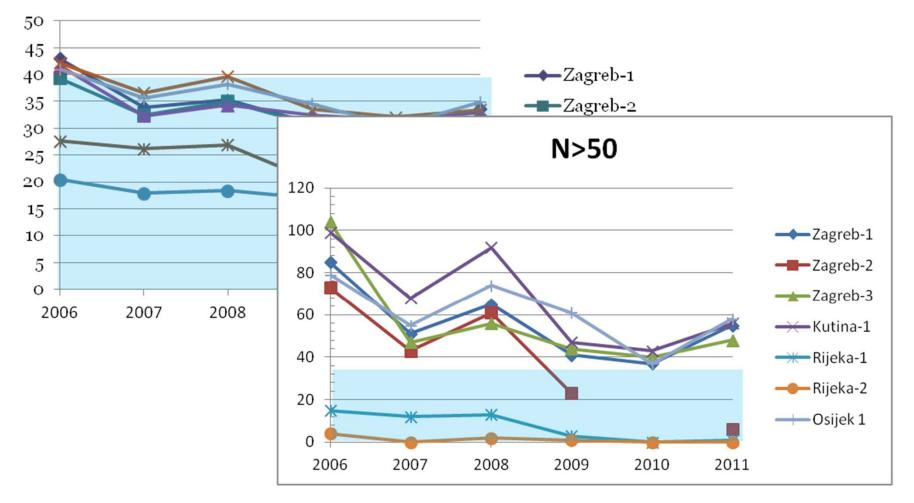
Putaud et al. 2010 A European aerosol phenomenology e 3: Physical and chemical characteristics of particulate matter from 60 rural, urban, and kerbside sites across Europe



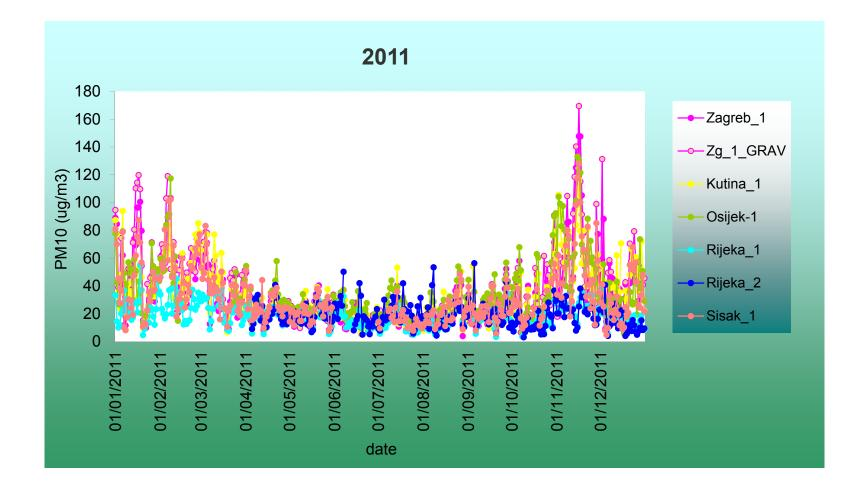


Urban stations-2006.-2011.

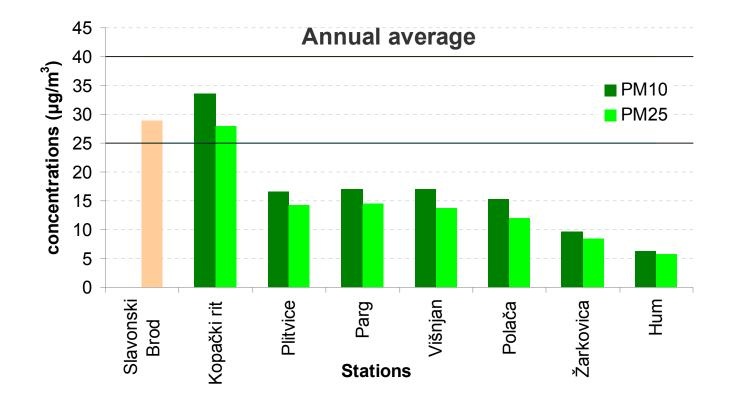
Annual Average



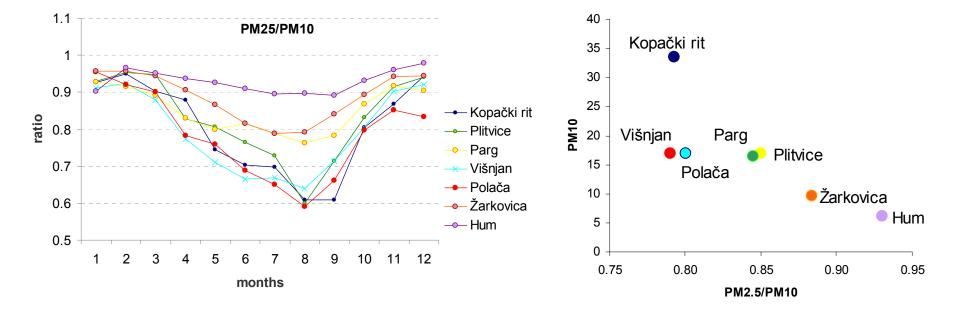
Annual course-urban stations



Rural background station+SB



PM2.5/PM10 ratio-rural background stations







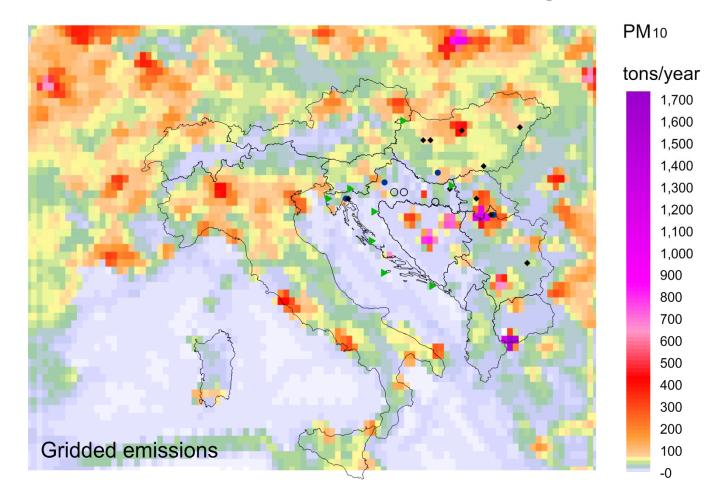


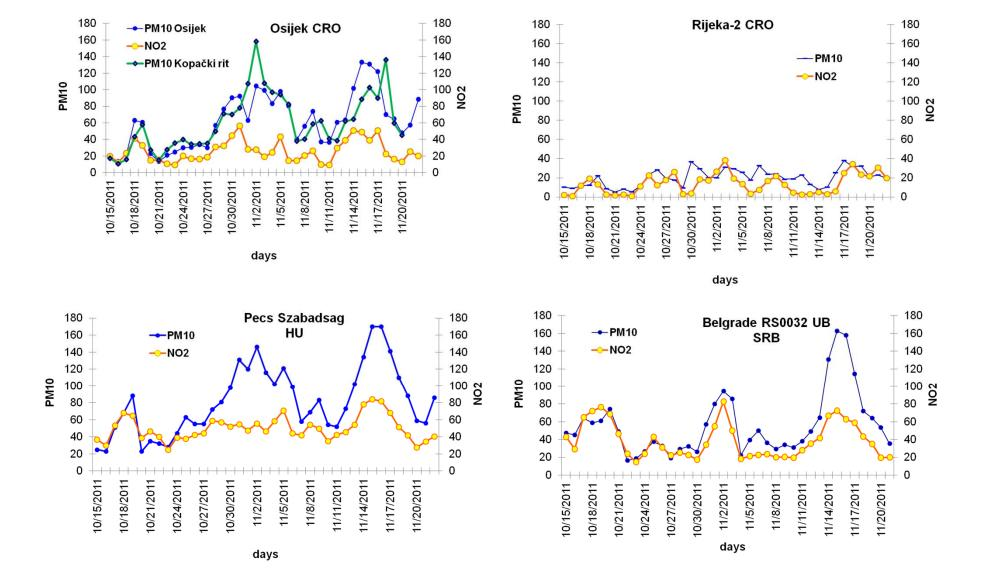




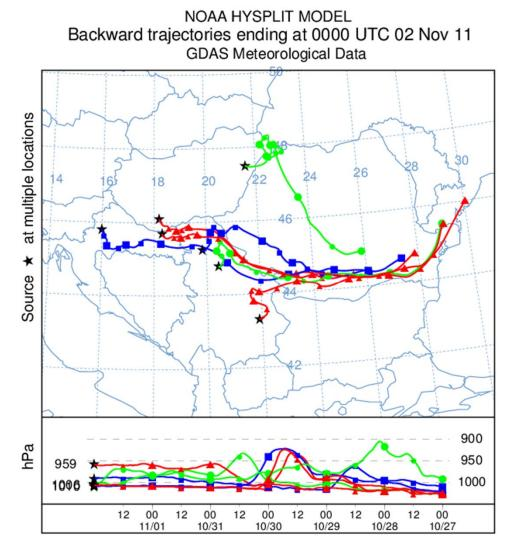
PM episode Eastern Europe

Stations used in the analyses

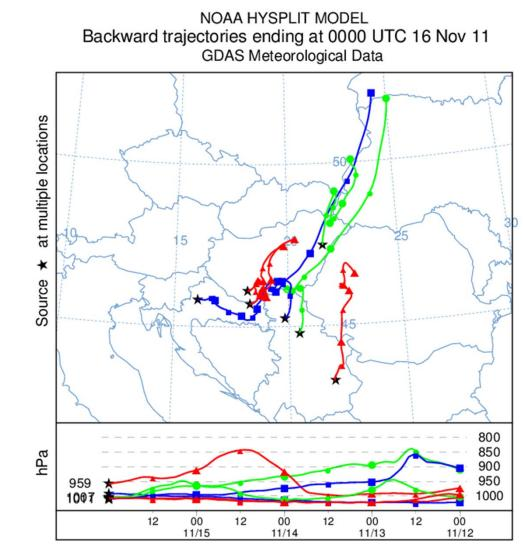




Trajectories - 2. November 2011



Trajectories-16 November

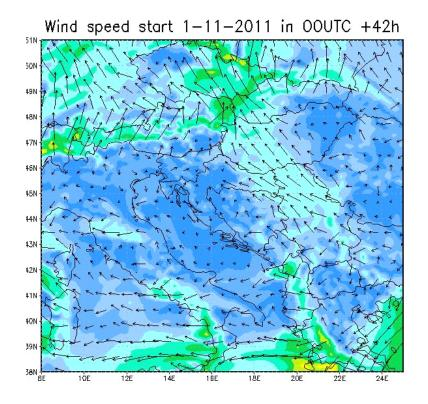


ARW WRF simulations

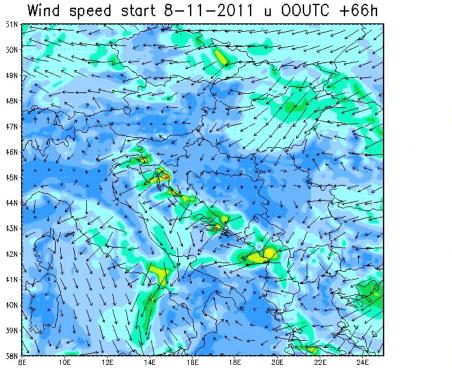
- Numerical weather prediction (NWP) simulations WRF ARW 3.1.1 model
- Lambert conformal projection and a two-way nested grids with horizontal resolution of 9-km, 3-km and 1-km, respectively.
- vertical grid 28 terrain-following hydrostatic pressure coordinate levels with the top level located at 50 hPa.
- Initial and boundary conditions were updated every six hours with data form Global Forecast System (GFS) at a 1° resolution.
- The physical schemes used in this study are:
 - WSM 3-class simple ice scheme for microphysics (Hong et al., 2004),
 - Rapid Radiative Transfer Model RRTM (Mlawer et al., 1997) for long wave radiation,
 - MM5 Shortwave scheme (Dudhia, 1989) for short wave radiation,
 - Monin-Obukhov scheme (Monin and Obukhov, 1954) for surface layer options, and
 - Yonsei University (YSU) planetary boundary layer (PBL) scheme (Hong and Dudhia 2003), w

WRF wind fields

2 November 18 UTC



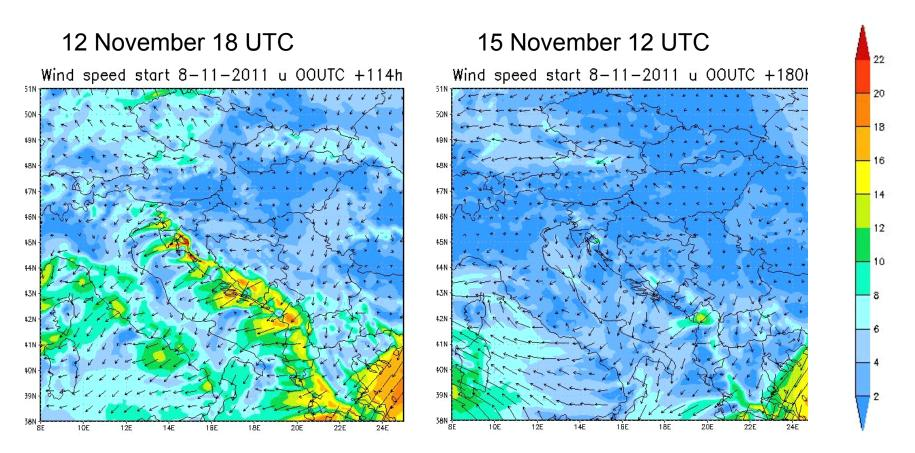
10 November 18 UTC



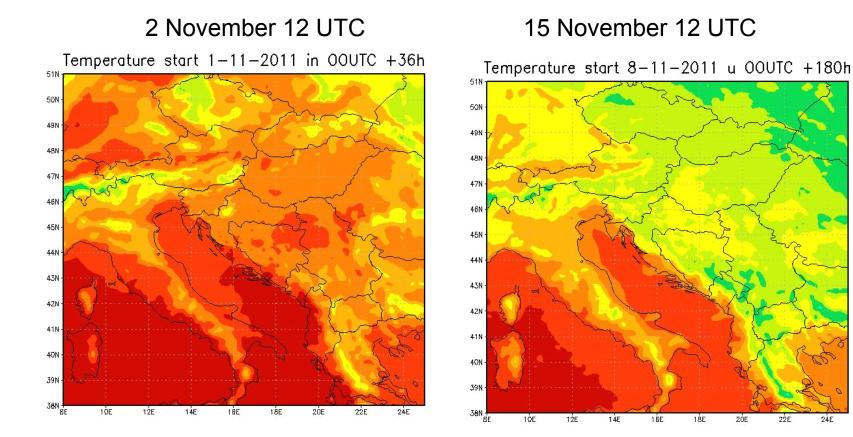
- 16


- 14

Wrf-wind-cont.



WRF -temperatures





Natural source


- Trajectories that conects high conentrations with air mases from area that represent natural source (Sahara, desert, bare land).
- High wind speeds that acts as a trigger for resuspension processess

Satelite data

Global MODIS vegetation indices are designed to provide consistent spatial and temporal comparisons of vegetation conditions.

Global MOD13Q1 data are provided every 16 days at 250-meter spatial resolution as a gridded level-3 product in the Sinusoidal projection.

The enhanced vegetation index (EVI) is an 'optimized' index designed to enhance the vegetation signal with improved sensitivity in high biomass regions and improved vegetation monitoring through a de-coupling of the canopy background signal and a reduction in atmosphere influences.



Conclusions

- Stable meteorological conditions over Eastern Europe under infl. of large high pressure system enabled the acumulation of PM which led to high regional concentrations over 2 periods in November 2011.
- Back trajectories all stations with peaks in PM10 concentrations were under the influence of the same air masses, eastern for the first episode and north eastern for the second episode.
- Elevated PM10 concentrations in the second episode are combination of local anthropogenic emissions, regional transport as well as the resuspension over the bare natural and agricultural surfaces in Hungary, Serbia and Croatia driven by the strong wind.
- Chemical analyses of the core elements would confirm this conclusion. Chemical speciation needed for SA studies.