

APPLICATION OF NUMERICAL SIMULATION TO THE STUDY OF ATMOSPHERIC ALLERGENIC POLLEN IN CATALONIA (NE SPAIN)

Marta Alarcón (1), Jordina Belmonte (2) and Sara Ortega (1)

(1) Departament de Física i Enginyeria Nuclear, Universitat Politècnica de Catalunya. Barcelona. Spain. <u>marta.alarcon@upc.edu</u> <u>sara.ortega.jimenez@upc.edu</u>

(2) Unitat de Botànica and ICTA. Universitat Autònoma de Barcelona, Bellaterra, Spain. jordina.belmonte@uab.cat



UAB



Institut de Ciència i Tecnologia Ambientals

Introduction

The aim of this work is to analyze the role of long-distance transport in determining the concentration of airborne *Betula* pollen observed in the pollen records from eight aerobiological stations across Catalonia. To discriminate between the long-range transport and the local influence, we hypothesized that long distant transport was indicated by simultaneous peaks at the majority of the Catalan monitoring stations, taking into account that birch plants are not present around most of them. Afterward, we used atmospheric back trajectories and the synoptic charts to describe the flux responsible for the transport for the days of pollen arrival. Finally, we applied a source-receptor model to infer the probable source regions of the birch pollen arriving to Catalonia.

Material & Methods


Pollen record

- 8 monitoring stations across Catalonia, NE Spain.
- Daily samples with a Hirst sampler analyzed with the standard Spanish methodology (Galán et al. 2007)
- Period 1994 -2009, from 1st March to 31th May

Atmospheric transport

- Backward isentropic 96-h back-trajectories at 1500 m





Distribution maps of the most common birch species (*Betula pendula* Roth. and *Betula pubescens* Ehrh) in Europe asl, starting at 12 UTC from (41.8° N, 1.5° E) with Hybrid Single-Particle Lagrangian Integrated Trajectory model (HYSPLIT-4) (NOAA) (Draxler & Rolph 2003). - Synoptic charts from the FNL/GDAS (NOAA) archive

Source areas

- source-receptor model based on the Seibert methodology (Seibert et al., 1994)
- grid with 2601 cells of $1^{\circ} \times 1^{\circ}$ lat/lon
- two back trajectories per day (00 and 12 UTC). A total of 2392 trajectories
- 72-hours long
- 60-min time steps. A total of 172224 end points.
- 1st March to 31th May
- period 1997-2009
- logarithmic mean pollen concentration

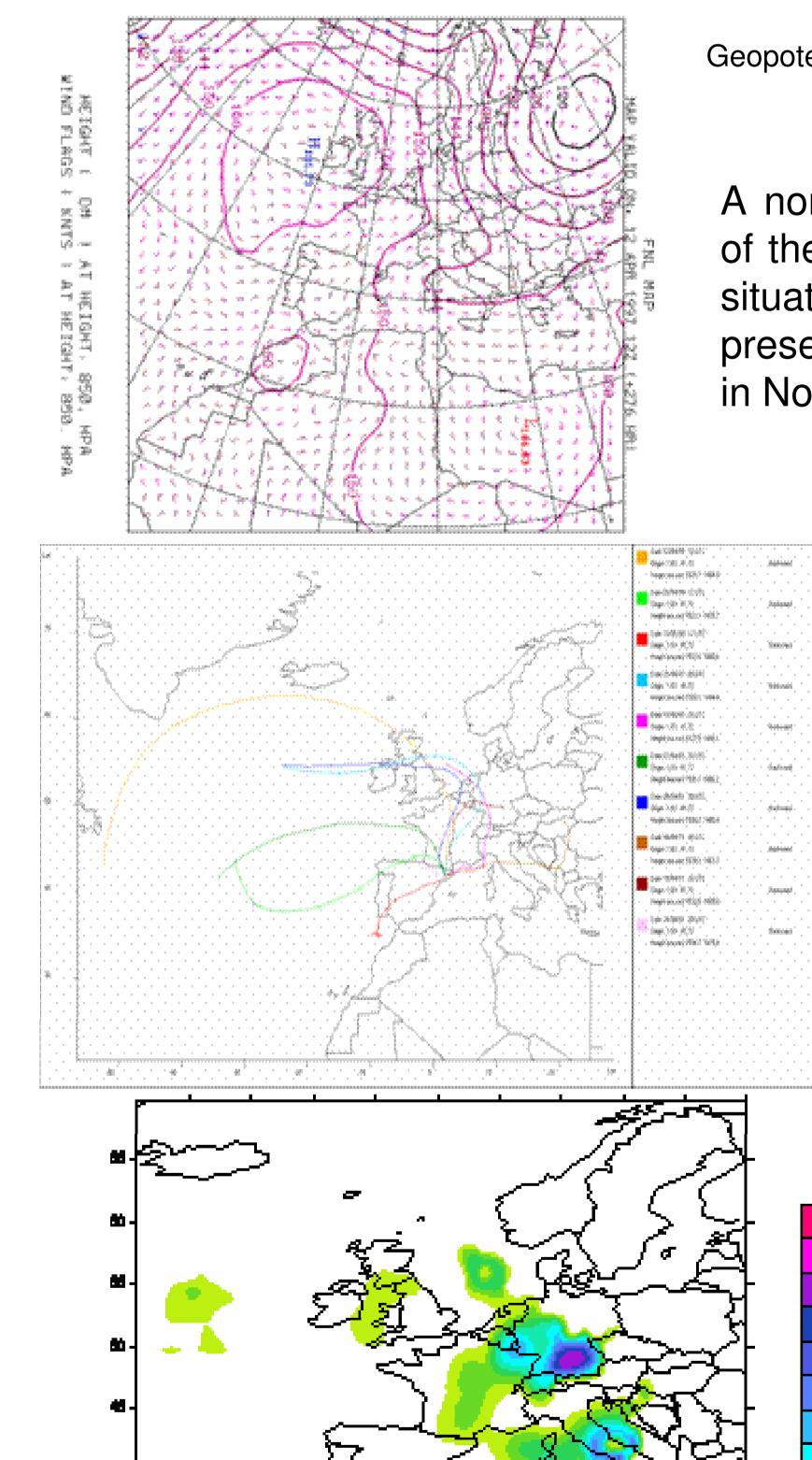
Results

Year	Barcelona	Bellaterra	Girona	Lleida	Manresa	Tarragona	Tortosa	Vielha
1994	26/03	26/03						
	08/04	08/04						
	12/04	12/04						
		01/05						
1995	09/04	09/04						
1997	29/03	29/03	28/03	29/03	30/03	29/03		
	02/04	02/04	02/04	04/04	02/04	03/04		
	12/04	12/04	missing	12/04	12/04	12/04		
	21/04	21/04	21/04	21/04	21/04	21/04		
1999	03/04	03/04	03/04	03/04	03/04	03/04		
	06/04	06/04	06/04	06/04	07/04	-		
	13/05	13/05	13/05	13/05	13/05	13/05		
2001	29/05	28-30/05	29/05	29/05	29/05	29/05		
2002	22/03	22/03	23/03	-	23/03	22/03		
	21/04	21/04	21/04	21/04	22/04	21/04		
	23/04	23-25/04	25/04	25/04	25/04	25/04		
2003	01/04	01/04	01/04	02/04	missing	01/04		
2004	05/04	05/04	05/04	-	-	-		05/04
	25/04	25/04	25/04	25/04	25/04	missing		26/04
	18/05	17/05	17/05	17/05	17/05	18/05		17/05
2005	13/04	13/04	13/04	13/04	12-13/04	13/04		-
	22/04	22/04	22/04	-	22/04	-		22/04
2006	26/04	27/04	26-27/04	26/04	26/04	27/04	26/04	25/04
	29/04	30/04	29/04	29/04	29/04	29/04	29/04	29/04
2007	15/04	15/04	15/04	16/04	15/04	15/04	15/04	missing
	19/04	19/04	-	20/04	-	19/04	19/04	18-21/04
2008	07/04	07/04	07/04	06/04	07/04	-	07/04	06/04
	26/04	26/04	25/04	25/04	26/04	26/04	27/04	25/04
2009	24/04	24/04	24/04	24/04	24/04	24/04	24/04	24/04

Betula pollen episodes observed in Catalonia (dd/mm of the pollen peak).

In bold the episodes of special interest for the coincidence in all or most of the sampling points.

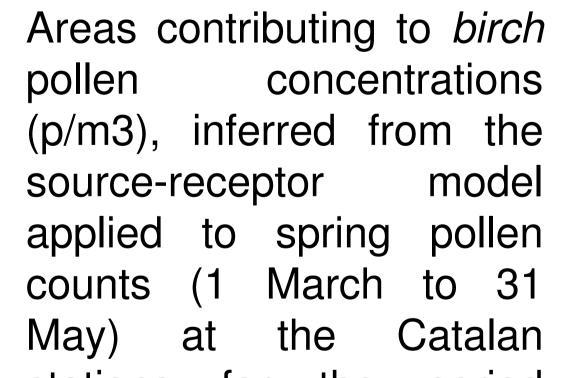
Betula 2006



Geopotential height 850 hPa 97/04/12 (12 UTC)

A northern flux was the responsible of the pollen arrivals, with a synoptic situation characterized by the presence of a high pressure system in North Europe

> Back trajectories at 1500 m high for the peak day corresponding to each episode showed a northern provenance



Mean daily airborne birch pollen concentrations in the Catalan stations for 2004 and

2006. The fact that birch pollen peaks appeared simultaneously in different stations across the Catalan geography indicated a broad scale phenomenon, dominating over the local influence.

stations for the period

Conclusions

This study has been centred in birch pollen episodes in which the transport could cover thousand of kilometres. Long range transport and probable source areas in central Europe were well described with Hysplit back trajectories and the application of a source-receptor model (SRM). SRM showed that the area in Europe from Switzerland to central Germany, with a strong core in the Black Forest Region (SW of Germany), was the most probable area of emission responsible of the pollen peaks collected in Catalonia. This region is covered by extensive birch forests.

This long range transport can have consequences in the understanding of modern pollen genetic diversity and also give some clues for future interpretations of fossil pollen diagrams. Also, because of the reported allergenicity of the birch pollen and its cross reactivity with pollen from other related species (*Alnus*, *Corylus*) present in the territory, the correct understanding of the pollen dispersal is an urgent demand of the health care system.

References

Belmonte, J., Vendrell, M., Roure, J.M., Vidal, J., Botey, J. and Cadahía, A. (2000) Levels of Ambrosia pollen in the atmospheric spectra of Catalan aerobiological stations. Aerobiologia, 16: 93-99.

Belmonte, J., Alarcón, M., Àvila, A., Scialabba, E., Pino, D. (2008). Long-range transport of beech (*Fagus sylvatica* L.) pollen to Catalonia (northeastern Spain). International Journal of Aerobiology, 52: 675-687.

Draxler R.R. i Hess G.D. (1997) Description of the HYSPLIT modeling system, NOAA Technical Memorandum, ERL, ARL-224, 24 pp., National Oceanic and Atmospheric Administration, Boulder, Colorado.

Galán C, Cariñanos P, Alcázar P, Domínguez E (2007). Manual de calidad y gestión de la Red Española de Aerobiología. Universidad de Córdoba, Spain.

Seibert P., Kromp-Kolb H., Balterpensger U., Jost D.T., Schwikowski M., Kasper A. and Puxbaum H. (1994) Trajectory analysis of aerosol measurements at high alpine sites. In: P.M. Borrel, P. Borrell, T. Cvitas and W. Seiler (Eds.) Transport and Transformation of Pollutants in the Troposphere. Academic Publishing, Den Haag. 689-693.

Acknowledgements

This research was supported by the projects CGL 2009-11205 and CONSOLIDER-Ingenio 2010 (GRACCIE), both financed by Govern of Spain. This work is included in the "COST Action ES0603: EUPOL Assessment of production, release, distribution and health impact or allergenic pollen in Europe". It has also benefited from data from the Aerobiological Network of Catalonia (Xarxa Aerobiològica de Catalunya) which is supported by Laboratorios Leti, S.L. and the Govern de Catalunya (2002SGR00059, 2005SGR00519 and 2009SGR1102 projects). We also thank our colleagues Pedro Arnau, Miquel Ninyerola, Joan M. Roure and Agustí Lobo for help in manuscript preparation